

ASX Announcement & Media Release

Marvel Loch Exploration Update – Boomerang Gold RC drilling commences

Date: 3 May 2024 ACN: 126 741 259 ASX Code: KGD

Highlights

- RC drilling commenced this week for gold with testing including rare earth elements
- The newly defined gold anomaly sits in a magnetic low which is highly encouraging
- Located along a NW 310-330° orientation within a magnetic low the optimal configuration as most of the gold deposits in the Southern Cross Goldfields strike in the same direction.
- Cross-cutting north-east (050°) structure in the vicinity of the geochemistry results contains a historical Kula Gold RC hole which had a result of 1m at 2.6g/t gold at 54m
- Being 5km from the Marvel Loch gold processing plant and infrastructure, aligns with Kula Gold's strategy of exploring near to existing operations to fast track any discovery to monetary success
- Assaying for Rare Earth Elements (REE) will also be tested following positive indications from historic drilling in the tenement

Kula Gold Limited ("Kula Gold" or "the Company") (ASX: KGD) reports that RC drilling has commenced at the Boomerang Gold Prospect at the Marvel Loch Project (KGD 100%), near Southern Cross WA.

The prospect is north of the Nevoria Gold Mine (+600,000 ounces gold), east of the circa 2.4million ounces Marvel Loch Gold Mine and west of the Mt Palmer Gold Mine (+150,000 ounces gold) all of which produced gold at more than 4 grams/tonne.

Kula's Managing Director Ric Dawson comments:

"This reconnaissance RC drilling is a limited metreage programme to test the gold UFF geochemistry anomaly following up a 1m at 2.56g/t intercept from previous drilling in the Boomerang Kaolin Deposit, as well as possible rare earths potential."



Kula Gold Limited ACN 126 741 259

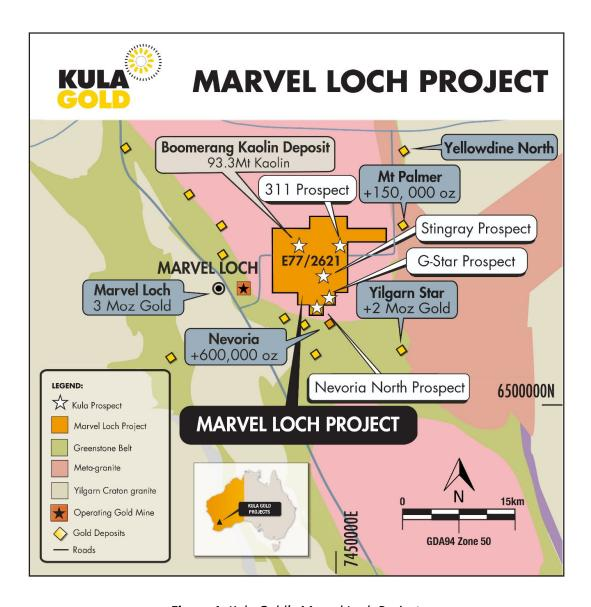


Figure 1: Kula Gold's Marvel Loch Project.

Boomerang Gold Prospect (100% wholly owned)




Figure 2: Boomerang Gold Prospect RC drilling.

The second round of planned close spaced ultra fine fraction (UFF) soil sampling was completed by the Kula Gold team on a 20m x 20m grid and has better defined the gold anomaly over 200m in length with an orientation of NW 310-330 $^{\circ}$ coinciding with a magnetic low as shown in Figure 3 below:

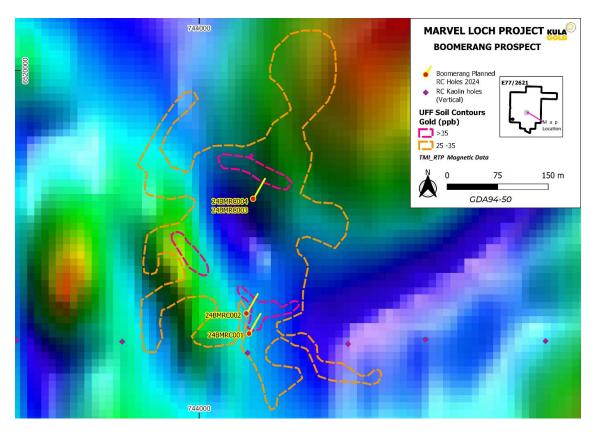


Figure 3: Boomerang Gold Prospect with gold UFF soil anomaly and proposed RC drill collars over magnetic TMI_RTP.

Additional Gold Prospects

The Kula Gold team is continuing to further develop existing gold prospects in the Marvel Loch Project; Stingray Prospect, Crayfish Prospect, Nevoria North Prospect and G-Star Prospect.

Results from recent UFF soils programmes (gold and multi-element) will be reported in due course.

This release was authorised by the Managing Director

For Further Information, Contact:

Ric Dawson – Managing Director T: +61 8 6144 0592 cosec@kulagold.com.au www.kulagold.com.au

Competent Person Statement

The information in this announcement that relates to geology, exploration and visual estimates is based on, and fairly represents, information and supporting documentation compiled by Mr. Ric Dawson, a Competent Person who is a member of the Australian Institute of Mining and Metallurgy. Mr. Dawson is a Geology and Exploration Consultant who has been engaged by Kula Gold Limited and is a related party of the Company. Mr. Dawson has sufficient experience, which is relevant to the style of mineralisation, geology and type of deposit under consideration and to the activity being undertaken to qualify as a competent person under the 2012 edition of the Australasian Code for Reporting Exploration Results, Mineral Resources and Ore Reserves (the 2012 JORC Code). This market announcement is issued with the prior written consent of Mr. Dawson as to the form and context in which the exploration results, visual estimates and the supporting documentation are presented in the market announcement.

References:

ASX Release - New G-Star Gold Prosect at Marvel Loch- Airfield Project - 9 June 2021

ASX Release – RC Drilling of Kaolin/Halloysite has Commenced at the Boomerang Kaolin Prospect

- Marvel Loch Airfield Project - 22 November 2021

ASX Release - High Quality Kaolin Drilling Results—Boomerang Prospect -20 June 2022

ASX Release – Marvel Loch Exploration Update- 8 February 2024

ASX Release - Marvel Loch Exploration Update - 22 February 2024

ASX Release – Marvel Loch Exploration Update – 10 April 2024

ASX Release – Marvel Loch RC drilling to commence - 29 April 2024

BOOMERANG DEPOSIT

ASX Release – Boomerang Kaolin Deposit- Maiden JORC Resources - 20 July 2022

Kula Gold confirms that it is not aware of any new information or data that materially affects the information included in the original market announcements, and that all material assumptions and technical parameters underpinning the estimates in the relevant market announcements continue to apply and have not materially changed. The Company confirms that the form and context in which the Competent Persons findings are presented have not been materially modified from the original market announcements.

About the Company

Kula Gold Limited (ASX: KGD) is a Western Australian mineral exploration company with expertise in the discovery of new mineral deposits in WA. The strategy is via large land positions and structural geological settings capable of hosting ~+1m oz gold or equivalent sized deposits including lithium.

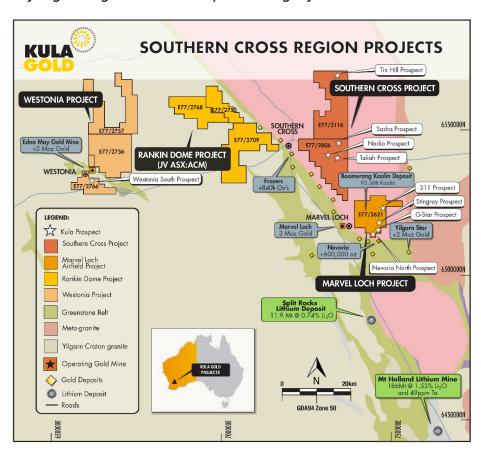
The Company is advancing projects within the South West region of WA for Lithium and Gold.

The Company has a history of large resource discoveries with its foundation being the Woodlark Island Gold project in PNG, (+1m oz gold) which was subsequently joint ventured and sold to Geopacific Resources Limited (ASX: GPR).

Kula Gold's recent discovery was the large 93.3mt Boomerang Kaolin Deposit near Southern Cross, Western Australia— maiden resource annouced 20 July 2022. This project is in the economic study phase and moving to private equity funding or trade joint venture. The exploration team are busily working towards the next mineral discovery, potentially gold in any of our projects or lithium, caesium or tantalum near the world class Greenbushes Lithium Mine or Mt Holland Lithium Mine.

Appendix A:

Kula Gold's Marvel Loch, Southern Cross, Rankin Dome and Westonia Projects, location of regional gold mines and preexisting infrastructure



APPENDIX B: PROPOSED RC DRILL LOCATIONS (subject to change)

Proposed Hole ID	Easting (m)	Northing (m)	RL (m)	Dip	Azimuth	Depth (m)
24BMRC001	744074	6519610	415	-60	30	100
24BMRC002	744070	6519640	415	-60	30	100
24BMRC003	744080	6519810	415	-50	30	100
24BMRC004	744080	6519810	415	-70	30	140

APPENDIX C: JORC Code, 2012 Edition – Table 1 Report

Section 1 Sampling Techniques and Data

Criteria	Commentary				
Sampling techniques	Sample Methodology for UFF Soil Samples				
	 A shovel is used to break up and homogenize a bulk sample from the upper 150-200mm of the B (or C, where necessary) horizon. Rocks and pisolites are removed by hand. A scoop is used to place a sample of the clay-rich material into a prenumbered Geochem sachet. Between 200-500g is collected for each sample, pending a visual estimate of the clay content (larger samples are taken where a higher sand content is observed, to ensure the laboratory can obtain enough clay fraction for the analyses). Upon completion of sampling, excess soil is poured back into the hole, the grass sod replaced and stamped back into place. The site is not marked to avoid ingestion of marking materials by livestock. All sampling equipment is thoroughly washed and cleaned before moving to the next site. UFF soil samples will be sent to Labwest in Malaga for gold and multielement analysis using their Ultrafine+™ process. Approximately 2g of the reactive 2-micron clay fraction is obtained, with microwave digestion, and results are read using the latest low detection level ICPMS technology 				
Drilling techniques	No drilling, only UFF soil sampling				
Drill sample recovery	There is no discernible relationship between sample weight and grade.				
Logging	 At the time of collection, the Kula Gold sample crew records relevant data for each sample in a field ledger against the SampleID. Quantitative data collected includes coordinates, project, prospect, date sampled, sample type, sample method and sample category (distinguishing primary and duplicate samples), sample depth, sample weight and a record of the people on the sampling crew. Qualitative data recorded includes sample hue/colour, moisture content along with any comments or geological observations that may assist in later interpretation of results. 				
Sub-sampling techniques and sample preparation	 The sampling methodology is deemed appropriate for the nature and style of sampling being undertaken. Sample size is considered appropriate for the grain size of the sample medium. Sample representivity: Soil samples: homogenisation of the B (or C) Horizon material in hole prior to sample collection ensures the sample is as representative as possible. 				

Criteria	Commentary
Quality of assay data and laboratory tests	 The analytical method and procedure were as recommended by the laboratory for exploration and are appropriate at the time of undertaking. The laboratory inserts a range of standard samples in the sample sequence, the results of which are reported to the Company. The laboratory uses a series of control samples to calibrate the mass spectrometer and optical emission spectrometer. All analytical work will be completed by an independent analytical laboratory.
Verification of sampling and assaying	 Results will be reviewed by two Kula Gold contract staff Senior Geologist as well as the Kula Gold contract staff Exploration Manager. Sample records will be recorded in field ledgers at the time of sampling, which were then digitalized into spreadsheets by geologists or field assistants. The digital data will be checked, spatially validated, and approved by a Kula Gold Geologist prior to submission for loading into the database. Independent data specialists use automated algorithms to load the data from the spreadsheets into the Sharepoint-hosted database, accessible by Kula Gold geologists in read only format. Independent data specialists upload all assay results to the database directly from the results file received from the laboratory. No adjustments have been made to the data.
Location of data points	 The location of each sample site is determined to an accuracy of ±3m using a handheld Garmin GPS. The grid system used is UTM GDA94 Zone 50.
Data spacing and distribution	 Soil sampling was generally conducted at 20m spacing along 20 -50m spaced lines though some samples were 10m spaced over the area and varied according to where mineralisation was appropriate. This spacing is appropriate for the early nature of the exploration within the project. No sample compositing has been applied.
Orientation of data in relation to geological structure	 Soil samples were conducted on north-south lines, oblique to the strike of the predicted magnetic structure due to previously cleared tracks and access and orientations still to be determined from historical vertical RC drilling.
Sample security	 Soils (UFF): 20 sequential sample packets are placed into boxes and sealed with masking tape. Boxes are transported directly to the laboratory by Kula Gold personnel
Audits or reviews	The sampling procedure demonstrated is fit purpose and overall meets good industry practice for rock chips sampling in these terrains.

Section 2 Reporting of Exploration Results (Criteria listed in the preceding section also apply to this section.)

Criteria	Commentary
Mineral tenement and land tenure status	 The Mavel Loch Project comprises one Exploration Licence granted E77/2621 Exploration Licence 5km east of the Marvel Loch Cross townsite which is 100% owned by Kula Gold Ltd. Native Title: Marlinya Ghoorlie (WC2017/007)— terms have been agreed in principle and royalty agreement currently being drafted.
Exploration done by other parties	 The Marvel Loch Project Sons of Gwalia 1996-2001, seeking potentially gold mineralisation within Archean granite-greenstone terrains. WAMEX A5214, A55903, A55904, A59093, and A63556
	No other exploration by other parties has been completed in the tenement E77/2621.
Geology	 The Southern Cross Project is in the southern part of the Ghooli Dome and is underlain by variably weathered Yilgarn Craton granites and amphibolite. The simplified geological succession in the prospect area consists of:
	 Up to 1m of transported sand, silt and gravel, Up to 8m of silcrete, Up to 59m of kaolin clay, and Up to 15m of weathered pegmatite and/or amphibolite, then fresh pegmatite and/or amphibolite.
	 The Dome is considered prospective for Archean lode style gold in granite was the targeted style of mineralisation, however the Competent Person acknowledges the possibility of greenstone hosted gold mineralisation (refer ASX release 2nd July 2021).
Drill hole Information	UFF soil sample locations are provided within figures in the next ASX announcement. Downhole depth and intercept depth are not applicable nor relevant.

Criteria	Commentary	Commentary				
Data aggregation methods	33 3					
Relationship between mineralisation widths and intercept lengths	 The mineralisation occurs within significant shear zones. This structure was followed along strike where possible and samples were taken across strike. No downhole intercept 					
Diagrams	 Included within this 	Included within this announcement				
Balanced reporting	Geostatistics are provide in the table below.					
	Samples n= 412	Gold (ppb)				
	Mean	16.1				
	Median	16.0				
	Standard Deviation	10.6				
	Maximum	49.0				
	Minimum	0.5				
Other substantive exploration data	The interface zone and base metals ge		associated with calcrete – a preferred sampling medium for gold			
Further work	 Further work includes geological mapping, systematic UFF sampling of the prospects and pending results, RC drilling may be engaged over the coming Quarters. 					